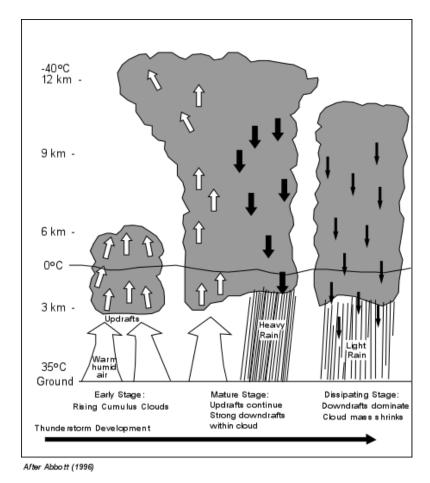
EENS 3050	Natural Disasters	
Tulane University	Prof. Stephen A. Nelson	
Exceptional Weather - Thunderstorms, Tornadoes, Nor'easters, & Drought		

This document last updated on 06-Nov-2014

Thunderstorms

Thunderstorms occur anywhere that warm moist air has absorbed enough heat to make the air less dense than the surrounding air. This commonly occurs along cold fronts, but can occur in other places as well, particularly where daytime heating forms hot air near the Earth's surface.

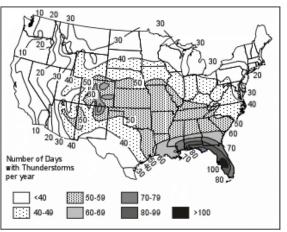
As the warm moist air rises it begins to cool and water begins to condense into tiny droplets that form clouds. Condensation of the water droplets in the clouds releases the latent heat of evaporation, adding heat to the rising air, thus decreasing its density and allowing it to rise to higher levels in the atmosphere. This rising air, called an updraft, starts to build clouds to heights of up to 6 km.



Further rising and cooling within the clouds causes more condensation, as well as the formation of ice crystals which release further latent heat and build cloud heights up to 12 km. Eventually the water droplets and ice crystals in the clouds become so large that they can no longer be supported by the uprising air mass, and they begin to fall forming rapid downdrafts on the leading edge of the cloud. In the mature stage of thunderstorm development updrafts and

downdrafts operate side by side within the cloud. This is the most dangerous stage of a thunderstorm because of the high winds accompanying the downdrafts, the heavy rain, as well as thunder, lightning, and possible hail and tornado development. Eventually the cloud reaches the dissipating stage as the downdrafts drag in so much cool dry air that it prevents further updrafts of warm moist air. With lack of updrafts of warm moist air, the cloud begins to dissipate and eventually it stops raining. Thunderstorms can form as single cells, with only one cloud mass, or as multiple cells, with several clouds moving along a similar path.

Although thunderstorms can occur nearly everywhere, they show an unequal distribution through the United States. Areas that receive the highest number of thunderstorms are areas where warm moist air moves northward from the Gulf of Mexico. As seen in the figure to the right, areas in southwestern Florida have over 100 days per year with a thunderstorm.



Hail - Hail is a rain of semi-spherical, concentrically layered ice balls that are dropped from some thunderstorms. Hail rarely kills people, but it does heavy damage to agriculture, roofs, and automobiles. The conditions necessary to form hail during a thunderstorm are:

- Large thunderstorms with high cloud tops formed from hot moist rising air.
- Upper level cold air with a large temperature contrast between the upper level air and the rising moist air.
- Strong updrafts within the thunderstorm to keep hailstones suspended in the cloud while layers of ice are added to the stones. When the stones become too large to be suspended by the cloud they fall to the surface as hail.

Although thunderstorms are most common along the Gulf coast, thunderstorms that produce hail are more common in the mid-continent region where temperature contrasts between upper air masses and the rising hot air are greater. Hail can range from pea-size stones to grapefruit size stones.

Lightning - Lightning is the electrical discharge from clouds that causes thunder. Thus, lightning occurs from all thunderstorms. Lightning is the major cause of forest fires and results in many deaths.



Between 1954 and 2013, an average of 51 deaths per year in the U.S.

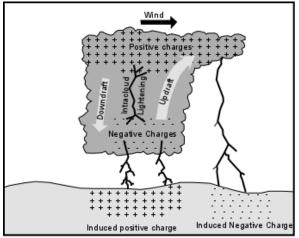
131 died in 1969 (deadliest year)

90% of lightning strike victims survive. Deaths from lightning have a similar distribution to the occurrence of thunderstorms, with Florida having both the most thunderstorms and the most lightning deaths.

Deaths from lightning usually occur outdoors as seen in the table here.

Locations of U.S. Lightning Deaths, 1959 - 1994					
Open fields, ball fields	27%				
Under trees	14%				
On boats & in water-related activity	8%				
On tractors & heavy road equipment	5%				
Golf courses	3%				
Via telephone	3%				
Unspecified	40%				
Gender					
Male	81&				
Female	9%				

Lightning is caused by an imbalance of electrical charge between and within clouds and the ground. Most of you have simulated lightning by walking across a carpet on a dry day and then touching a metal object like a door knob. Static electrical charge builds on your body and is discharged to the door knob as a bolt of electricity.



After Abbott (1996)

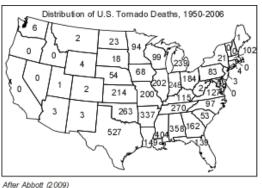
During the buildup of a thundercloud, charged particles of water droplets and ice become separated in the cloud. Positively charged particles are moved to the top of the cloud and negatively charged particles are moved to the bottom of the cloud.

The thundercloud then begins to interact with the ground. The negatively charged part of the cloud induces a build-up of positive charges on the ground. Similarly beneath the upper positively charged part of the cloud negative charges are induced in the ground below. When the difference in voltage between the oppositely charged parts of the cloud and the ground become great enough, the electricity is discharged as a bolt of lightning.

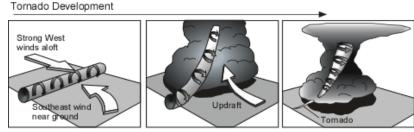
Note that lightning can travel from the cloud to the ground, from the ground to the cloud, and within the cloud itself. lightning travels at speeds of about 100,000 miles per hour, and usually includes several strokes that all occur within about 1/2 of a second. The discharge of electricity during a bolt of lightning heats up the air surrounding the bolt causing rapid expansion of the air. It is this rapid expansion of the air that causes the sound we call thunder.

Tornadoes

Tornadoes are funnel shaped clouds that are associated with thunderstorms. Tornadoes have wind velocities higher than hurricanes (up to 500 km/hr [318 miles per hour]), but affect a much smaller area than hurricanes. Over 70% of the tornadoes that occur on Earth occur in the great plains of the United States. Between 1920 and 2004 tornadoes caused 11,560 deaths in the United States, an average of 136 deaths per year. Tornado awareness has reduced the death toll over the last 40 years.



Tornado Development - A tornado develops within a severe thunderstorm when there is an excessive amount of *vertical wind shear*. Vertical wind shear is when upper level winds are blowing at a high velocity relative to lower level winds. Prior to the development of the thunderstorm strong high level winds blowing from the west initiates a spinning flow near the Earth's surface. This spinning flow takes the form of an invisible horizontally oriented cylinder. As the thunderstorm develops, strong updrafts of warm air lifts this rotating air into a more vertical position within the thundercloud, causing part of the thundercloud to rotate around the a vortex in a counterclockwise direction. Tornadoes form within this rotating air, usually at the rear flank of the thunderstorm, and extend down from the thundercloud occasionally reaching the surface. They travel at velocities between stationary and 110 km/hr, with cyclonic wind speeds up to 500 km/hr as noted above. The diameters of tornadoes range from a few tens of meters up to 1.5 km. They do not often remain in contact with the ground for long periods of time, but can skip across the surface as the thunderstorm moves along.



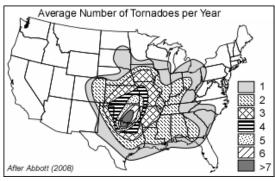
After National Weather Service (1992)

Tornado Intensity - The intensity of a tornado is classified by the Fujita tornado intensity scale shown in the table below. This was recently (2007) modified and is now called then Enhanced Fujita Scale. Since actually wind velocities during a tornado can only rarely be measured, both scales rely on post-tornado inspections to determine the damage done to various types of structures. This damage is then compared with damage done to similar structures in experiments. The wind velocity and the Fujita Scale rating of the tornado are then based on the comparison. The Enhanced Fujita scale was developed to more accurately reflect the correlation between wind speed and damage based on data collected over the years since the development of the original Fujita Scale. Note that wind velocities are generally lower for the Enhanced Fujita Scale.

F	ujita Scale	Enhanced Fujita Scale			
	3 Sec. Wind Gust Speed mph		3 Sec. Wind Gust Speed mph	Potential Damage	
FO	40-79	EF0	65-85	Minor damage. Peels surface off some roofs; some damage to gutters or siding; branches broken off trees; shallow-rooted trees pushed over. Confirmed tornadoes with no reported damage (i.e., those that remain in open fields) are always rated EF0.	
F1	79-117	EF1	86-110	Moderate damage. Roofs severely stripped; mobile homes overturned or badly damaged; loss of exterior doors; windows and other glass broken.	
F2	118-161	EF2	110-135	Considerable damage. Roofs torn off well-constructed houses; foundations of frame homes shifted; mobile homes completely destroyed; large trees snapped or uprooted; light-object missiles generated; cars lifted off ground.	
F3	162-209	EF3	136-165	Severe damage. Entire stories of well-constructed houses destroyed; severe damage to large buildings such as shopping malls; trains overturned; trees debarked; heavy cars lifted off the ground and thrown; structures with weak foundations blown away some distance.	
F4	210-261	EF4	166-200	Extreme damage. Well-constructed houses and whole frame houses completely leveled; cars thrown and small missiles generated.	
F5	262-317	EF5	>200	Massive Damage. Strong frame houses leveled off foundations and swept away; steel-reinforced concrete structures critically damaged; high-rise buildings have severe structural deformation. Incredible phenomena will occur.	

Tornado Frequency - Tornadoes have occurred in every state of the U.S. except Alaska. Because they are associated with strong thunderstorms, the frequency of tornadoes is closely related to the areas that have lots of thunderstorms, but also occur predominantly in the plains states where cold air descending from above the Rocky Mountains encounters warm air moving northward from the Gulf of Mexico.

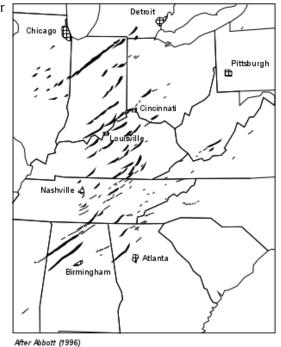
It is these contrasting air masses and their common paths of circulation which give rise to both the thunderstorms and the tornadoes.



U.S. Tornado Fatalities by Location 1985-2004				
Mobile Home	41%			
Permanent Home	30%			
Vehicle	10%			
Schools/Church	6%			
Outdoors	5%			
Business	5%			
Unknown	3%			

Since 1985, over 41% of deaths due to tornadoes in the U.S. have involved mobile homes. People in vehicles are much less likely to die.

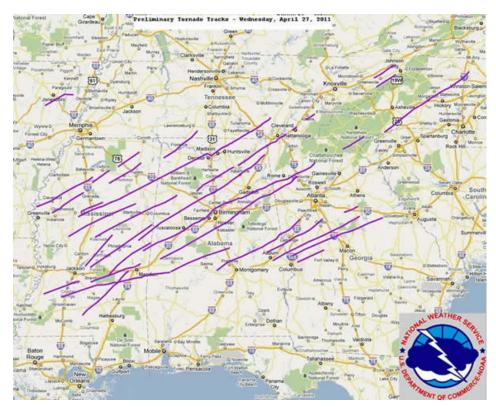
Tornadoes are most common during the spring and summer months. They often occur as swarms associated with cold fronts that move across the U.S. from west to east. One such swarm occurred between April 3rd and 4th, 1974. In 16 hours over 147 tornadoes touched down between Mississippi and Pennsylvania, including six tornadoes of F-5 intensity. This swarm killed 307 people, injured over 6,000, and caused property damage of about \$600 million. Note the generally northeast trending tracks of the tornadoes, which is typical of most tornadoes in the U.S.



Tornado Paths, April 3-4, 1974

2011 was a deadly year for tornadoes in the U.S. As of August 24, 1718 tornadoes had been reported in the U.S., with 1239 confirmed. Worldwide, 566 people died, with 550 in the U.S. The deadliest and most destructive were the April 27 outbreak in the southeastern U.S. and the Joplin, Missouri EF 5 tornado on May 22.

• Between April 25 and 28, 2011 over 300 tornadoes swept through the southeastern U.S. and killed 305 people (41 in Tuscaloosa, Alabama).



• On May 22, 2011, An EF5 tornado destroyed much of the town of Joplin Missouri, and killed 159 people. See video at www.youtube.com/watch?v=XT7CtF5ljxY

Tornado Damage - Tornado damage is caused by the high wind speed and high difference in atmospheric pressure between the tornado and its surroundings. The rotating winds can knock down weaker structures, and the extremely low pressure inside the tornado generates strong pressure differences between the inside and outside of buildings. This pressure difference causes roofs to be lifted and removed. The high winds pick up smaller objects including small structures, animals, people, cars, and especially mobile homes, and can carry these objects up to several kilometers. The debris picked up by the winds become rapidly moving projectiles that can become lethal when hurled against a human body.

Tornado Prediction and Warning - Tornadoes cannot be predicted with precision. However, when strong thunderstorm activity is detected, a *tornado watch* is generally issued for all areas that may fall in the path of the thunderstorm. Doppler radar can detect rotating motion within a thunderstorm and when this is detected, or a tornado is actually observed, a *tornado warning* is issued for all areas that may fall in the path of the thunderstorm.

Tornado Safety (from the Federal Emergency Management Agency, FEMA)

- If at home:
 - Go at once to the basement, storm cellar, or the lowest level of the building.
 - If there is no basement, go to an inner hallway or a smaller inner room without windows, such as a bathroom or closet.
 - Get away from the windows.
 - Go to the center of the room. Stay away from corners because they tend to attract debris.
 - Get under a piece of sturdy furniture such as a workbench or heavy table or desk and hold on to it. Use arms to protect head and neck.
 - If in a mobile home, get out and find shelter elsewhere.
- If at work or school:
 - Go to the basement or to an inside hallway at the lowest level.
 - Avoid places with wide-span roofs such as auditoriums, cafeterias, large hallways, or shopping malls.
 - Get under a piece of sturdy furniture such as a workbench or heavy table or desk and hold on to it. Use arms to protect head and neck.
- If outdoors:
 - If possible, get inside a building.
 - If shelter is not available or there is no time to get indoors, lie in a ditch or lowlying area or crouch near a strong building. Be aware of the potential for flooding. Use arms to protect head and neck.
- If in a car:
 - Never try to out drive a tornado in a car or truck. Tornadoes can change direction quickly and can lift up a car or truck and toss it through the air.
 - Get out of the car immediately and take shelter in a nearby building. If there is no time to get indoors, get out of the car and lie in a ditch or low-lying area away from the vehicle. Be aware of the potential for flooding.
- After the tornado:
 - Help injured or trapped persons Give first aid when appropriate. Don't try to move the seriously injured unless they are in immediate danger of further injury. Call for help.
 - Turn on radio or television to get the latest emergency information.
 - Stay out of damaged buildings. Return home only when authorities say it is safe.

- Use the telephone only for emergency calls.
- Clean up spilled medicines, bleaches, or gasoline or other flammable liquids immediately.
- o Leave the buildings if you smell gas or chemical fumes.
- Take pictures of the damage--both to the house and its contents--for insurance purposes.
- Remember to help your neighbors who may require special assistance--infants, the elderly, and people with disabilities.
- Inspecting utilities in a damaged home:
 - Check for gas leaks--If you smell gas or hear a blowing or hissing noise, open a window and quickly leave the building. Turn off the gas at the outside main valve if you can and call the gas company from a neighbor's home.
 - If you turn off the gas for any reason, it must be turned back on by a professional.

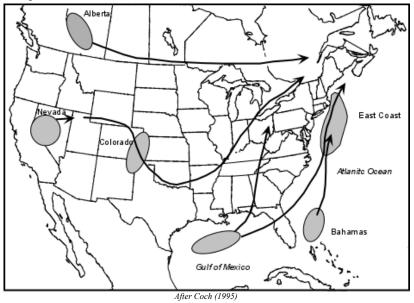
Mitigation of Tornado Disasters

Because tornadoes can strike anywhere and anytime there are thunderstorms, the best mitigation is for an educated populace to be aware of the conditions under which tornadoes develop and heed any tornado watches or warnings that are issued by a responsible agency, and practice the tornado safety tips listed above. The only other mitigation that can reduce the damage produced by tornadoes is building codes that require structures to be constructed with extra reinforcing of wood frames and masonry.

Other Severe Weather Phenomena

Nor'easters

Nor'easters are extratropical cyclonic storms that originate outside of the tropics. They are, like hurricanes, centers of low pressure with winds that circulate in a counterclockwise direction around the low pressure.

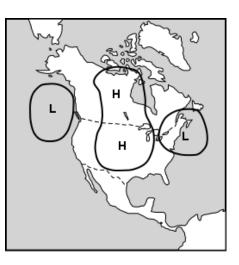


Nor'easters originate in various locations and move across the U.S., converging near the east coast. They are called Nor'easters because the cyclonic circulation causes winds to blow out of the northeast as the storms move up coast. Nor'easters usually have winds less than hurricane strength (<115 km/hr), but they last several days and can create storm surges up to 7 meters high.

Drought and Famine

In contrast to the exceptional weather conditions we have discussed so far, which tend to bring high quantities of rainfall, a drought is a period of time of abnormal dryness in a region. Droughts are slow onset hazards that may lead to secondary effects like famine.

In the U.S., droughts are caused when upper level air flow creates a long lasting high pressure ridge over the central U.S. The high pressure causes anticyclonic flow bringing dry air down to the surface. As this air sinks in the high pressure areas it warms and the relative humidity decreases further. Thus the air is so undersaturated with water that it sucks up even more water from the surface. Such persistent high pressure zones block the flow of warm moist air from the Gulf of Mexico, preventing storms that would normally bring rain. Such a condition existed in the central U.S. beginning in 1930, persisting to about 1936. This caused severe dust storms throughout the Midwest, giving the period its name - the great "Dust Bowl". The drought caused massive crop failure, malnutrition, the abandonment of thousands of farms, and large mass-migration of people to California.



Examples of questions on this material that could be asked on an exam

- 1. What conditions are necessary to form a thunderstorm?
- 2. What causes thunder?
- 3. What conditions are necessary for hail to form?
- 4. In the U.S., where are tornadoes most likely to occur and where are they least likely to occur?
- 5. What are the Fujita Scale and the Enhanced Fujita Scale and how are these values determined?
- 6. Why are mobile homes so potentially dangerous for tornado hazards?
- 7. If you are at home, where is the safest place to be during a tornado?
- 8. What methods can be employed to mitigate against tornado hazards?
- 9. In general, what causes a drought?

References

Return to EENS 3050 Homepage